

Figure 6.46 (sheet A) **Viewpoint 10: Tinto Hill** CUMBERHEAD WEST WIND FARM









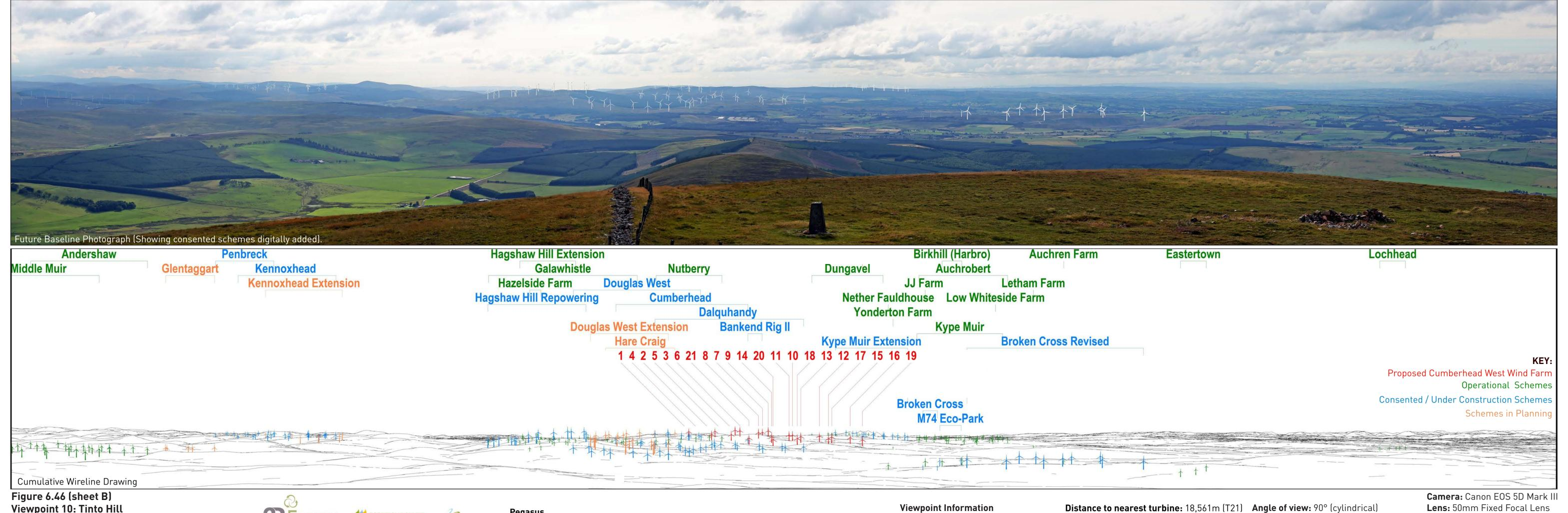
Viewpoint Information OS Reference: E 295316, N 634372 Ground level: 709m (AOD)

Distance to nearest turbine: 18,561m (T21) Angle of view: 90° (cylindrical) Bearing to centre of photograph: 295°

Principal distance: 500mm

Camera: Canon EOS 5D Mark III Lens: 50mm Fixed Focal Lens

Height: 1.5m Date & Time: 07/08/2018 16:00



Viewpoint 10: Tinto Hill CUMBERHEAD WEST WIND FARM










OS Reference: E 295316, N 634372 Ground level: 709m (AOD)

Bearing to centre of photograph: 295°

Angle of view: 90° (cylindrical) Principal distance: 500mm

Lens: 50mm Fixed Focal Lens Height: 1.5m

Date & Time: 07/08/2018 16:00



Viewpoint 10: Tinto Hill CUMBERHEAD WEST WIND FARM











Camera: Canon EOS 5D Mark III Lens: 50mm Fixed Focal Lens

Paper size: 841 x 297 mm (half A1) Height: 1.5m

Correct printed image size: 820 x 260mm Date & Time: 07/08/2018 16:00



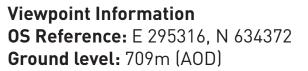
Figure 6.46 (sheet D) Viewpoint 10: Tinto Hill CUMBERHEAD WEST WIND FARM











Distance to nearest turbine: 18,561m (T21) Principal distance: 812.5mm Bearing to centre of photograph: 295°

Angle of view: 53.5° (planar) Paper size: 841 x 297 mm (half A1) Height: 1.5m

Correct printed image size: 820 x 260mm Date & Time: 07/08/2018 16:00

Camera: Canon EOS 5D Mark III Lens: 50mm Fixed Focal Lens